



Quick Deforestation monitoring system using the ALOS-2/PALSAR-2

February 25, 2016


Masanobu Shimada, Dr.

Associate Principal Researcher, EORC/JAXA Professor, Tokyo Denki University

Deforestation Monitoring in Brazil by Laband SAR on JERS-1/ALOS ©JAXA,METI 600km Application for deforestation Deforestation Area (Km2) 1.5 10 monitoring by provision of ALOS/SAR data to IBAMA (Brazilian Institute of **Environment and Renewable Natural** Resources) 5000 Contribution to declination of deforestation area in Brazil 1 Year (Aug. - July, i.e., 2011: Aug. 2010- July 2011)

Advanced Land Observing Satellite-2 "DAICHI-2" (ALOS-2)

ALOS-2 in-orbit configuration



ALOS-2/PALSAR-2 was launched on 24 May 2014, and is now operational.

L-band Synthetic Aperture Radar-2 (PALSAR-2)

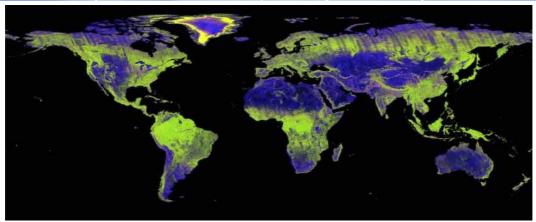
- Wide observable area (2,320km)
- Right-and-left looking function
- High resolutions (1-3m)
- Dual Polarization(HH+HV)
- ScanSAR Strip Mode SAR
- capable of observing day and night, and in all weather conditions.
- Succesor of ALOS/JERS-1 using same forest observation capabilty from 1990s

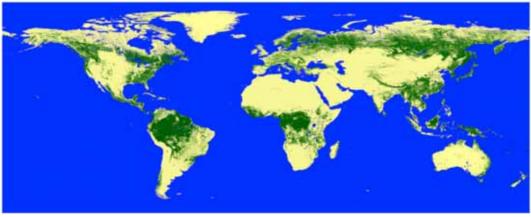
ALOS-2 will achieve significant contributions to:

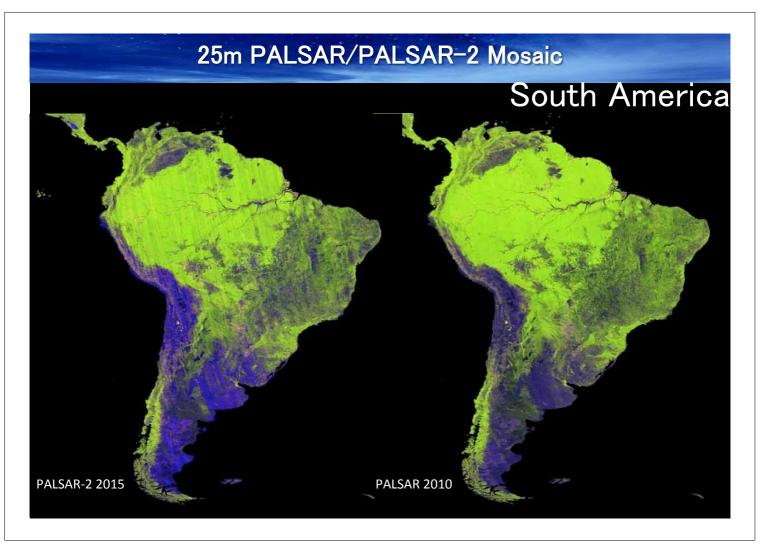
- Disaster Monitoring of Damage Areas
- Continuous updating of data archives related to national land and infrastructure
- Effective monitoring of cultivated areas
- Global monitoring of tropical rain forests to identify carbon sinks.

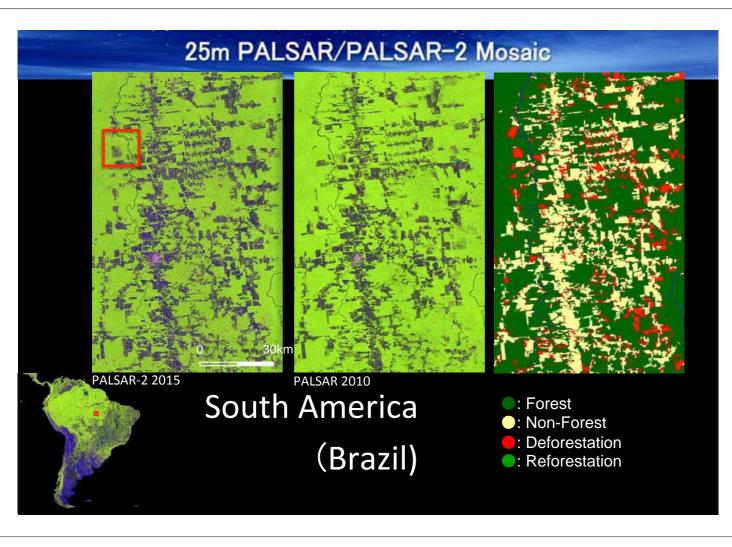
2

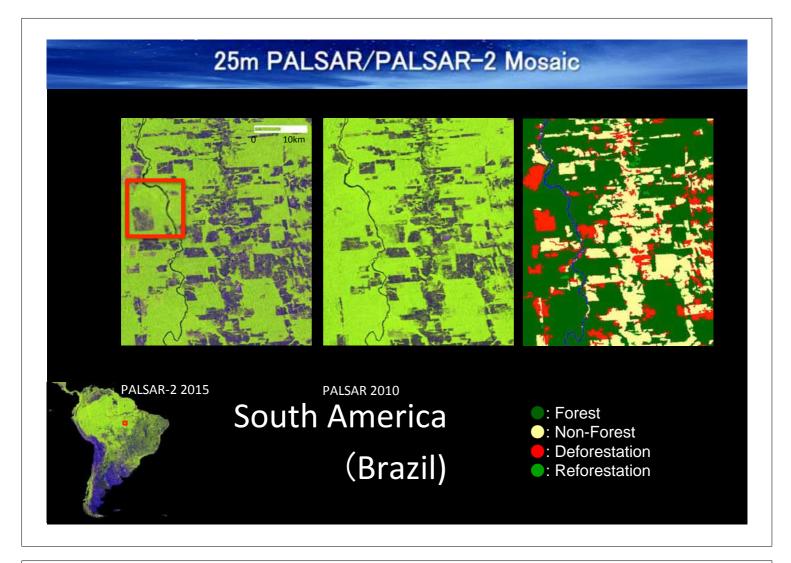
ALOS-2 PALSAR-2 Global Mosaic & Forest/Non-forest Map 2015 (25 m resolution, first generated)

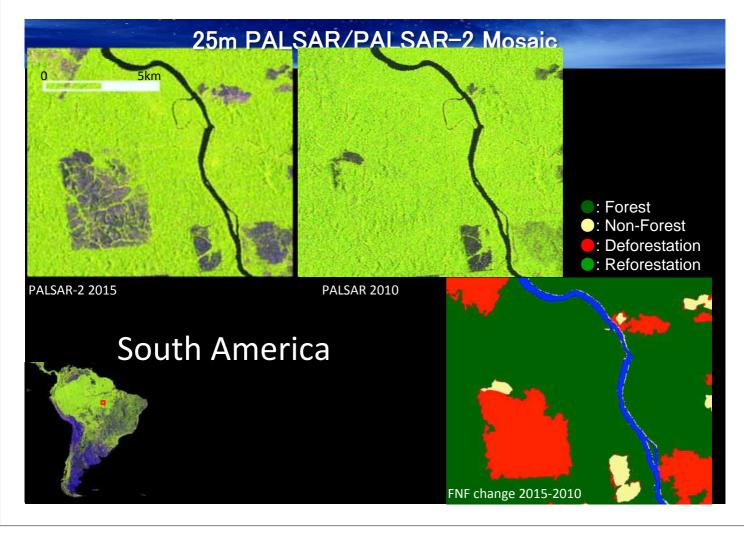


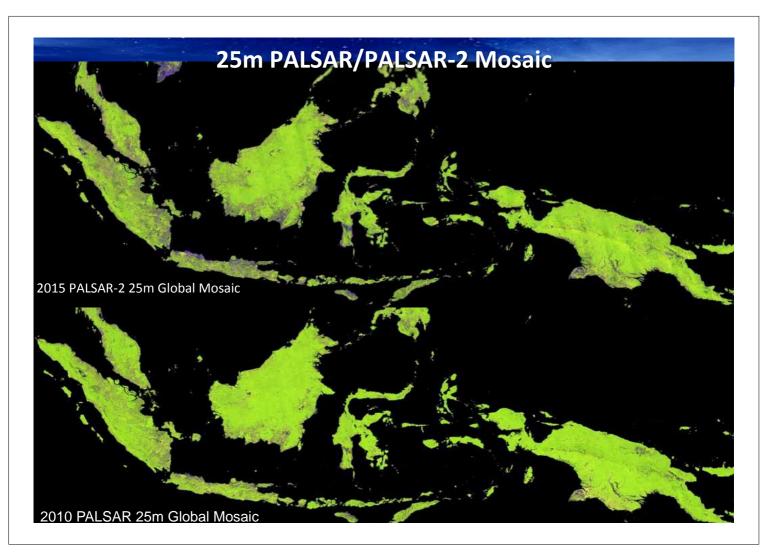


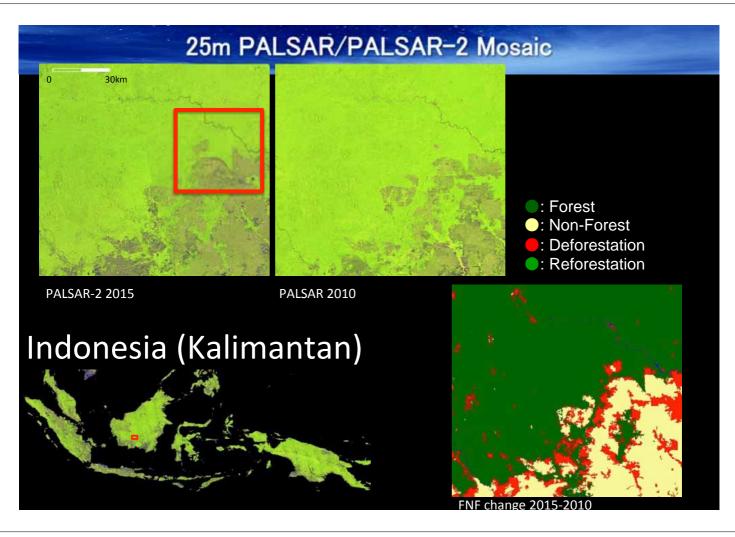


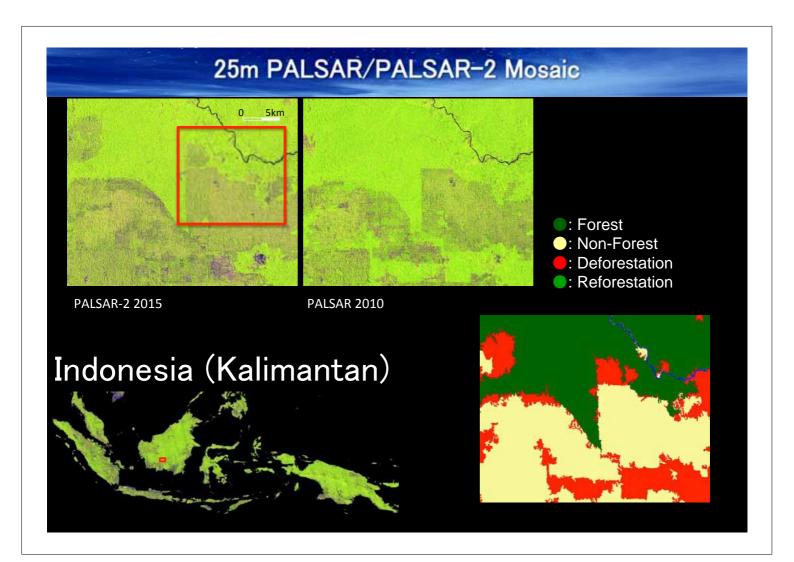


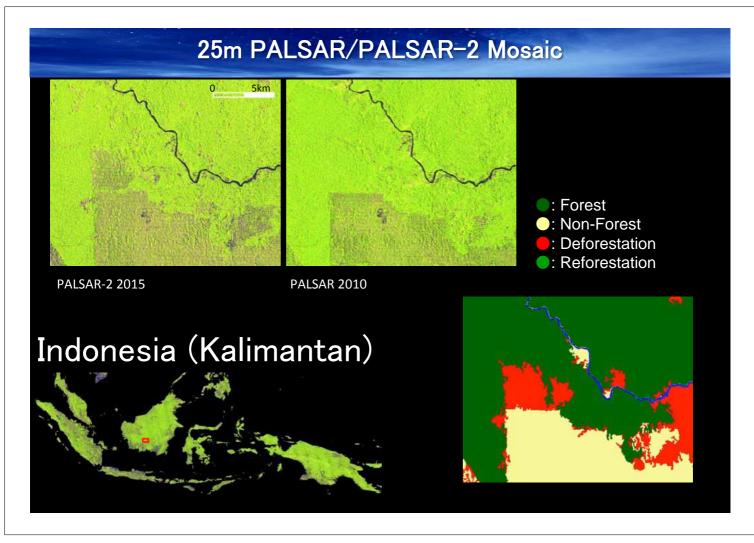





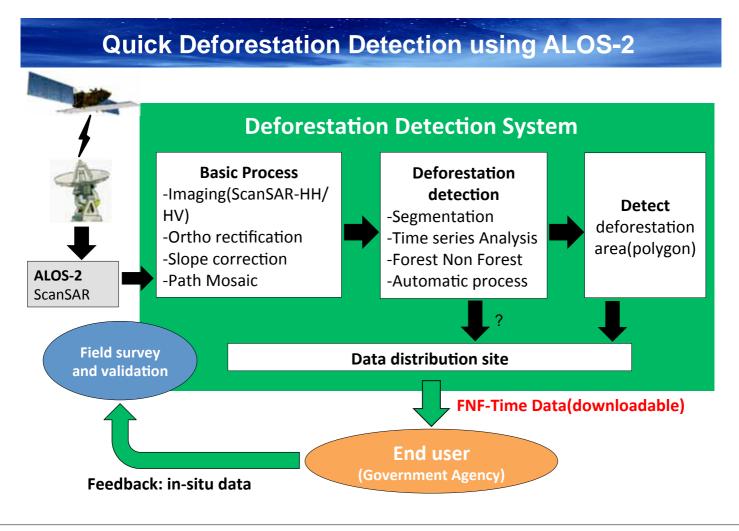








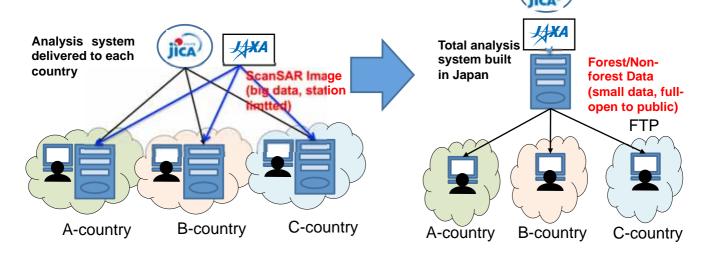




Concept of the analysis system

➤ JICA plans to expand their project internationally to such as Peru, Columbia(South America), Myanmar(Asia), Gabon(Africa), etc., not only Brazil deforestation Monitoring Project.

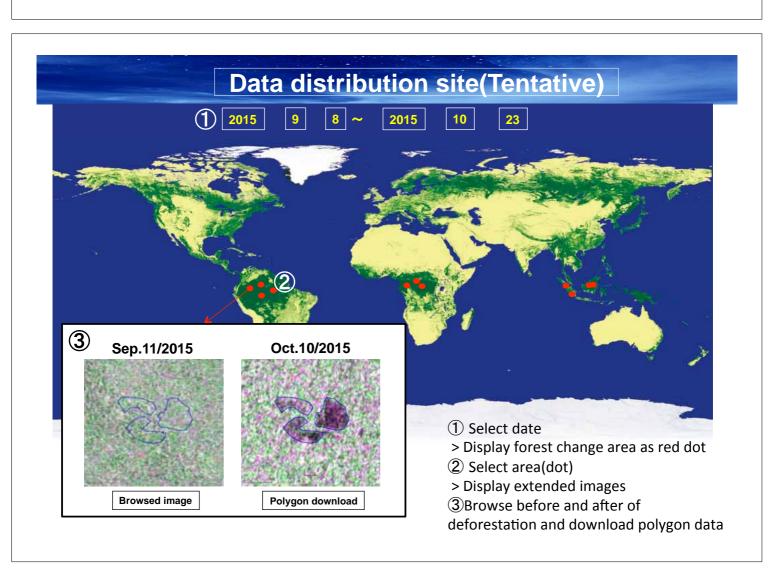
At that time, it is not to be installed analysis system in each country, but it will be constructed a Forest change detection system for intensive analysis. It will be ensured the horizontal deployment efficiently.



ALOS era(2007~2011)

ALOS-2 era(2016~)

14



General

- Five years project
- Quick deforestation monitoring system using the ALOS-2/PALSAR-2 time series analysis
- Open data using the internet

Schedule

- JAXA-JICA agreement to be finalized: March E 2016
- Computer installation.~Aug. 2016
- System start: Oct. 2016

16

Back Up

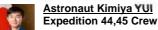
JAXA Activities

Space Transportation



Human Space Activities









Lunar & Planetary Exploration Program



18



As of August 2013

Aviation Program



Space Science



High Resolution Wide JAXA's Current and Future GOSAT-2 Swath (Optical) (JFY2017) **Satellite/Sensor Activities** (JFY2017 (TBD)) Earth CARE/CPR (JFY2017) GCOM-C (JFY2016)

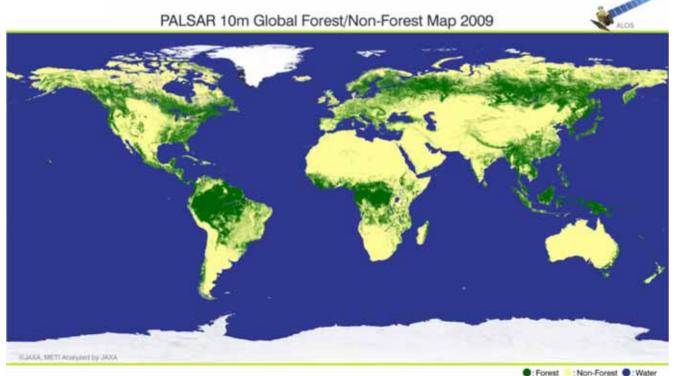


IBUKI (GOSAT)

(2009)

(2012)

10m Global Forest/Non-Forest Map by ALOS/PALSAR



Forest/non-forest map is the important geophysical information on investigating the temporal forest land change, terrestrial causes on global warming, and proceeding the activity on Reducing the Emission from Deforestation and forest Degradation plus (REDD+).

20

Deforestation Monitoring in Brazil by JERS-1/ALOS



2 10⁴


1 10⁴

1 10⁴

5000

2006 2007 2008 2009 2010 2011

Year (Aug. - July, i.e., 2011: Aug. 2010 – July 2011)



2007 (ALOS)

- Application for deforestation monitoring by provision of ALOS/ SAR data to IBAMA (Brazilian Institute of Environment and Renewable Natural Resources)
- Contribution to declination of deforestation area in Brazil

Forest cover change in Rondonia, Brazil)

2009 (ALOS/PALSAR)

13 years

1996 (JERS-1/SAR)

