

Committee on Earth Observation Satellites


WGDisasters – Meeting 14

RO Demonstrator Implementation Plan

and next steps

Helene de Boissezon, CNES Andrew Eddy, Consultant to CNES

Location [Virtual] 1 September 2020 @13:20 UTC



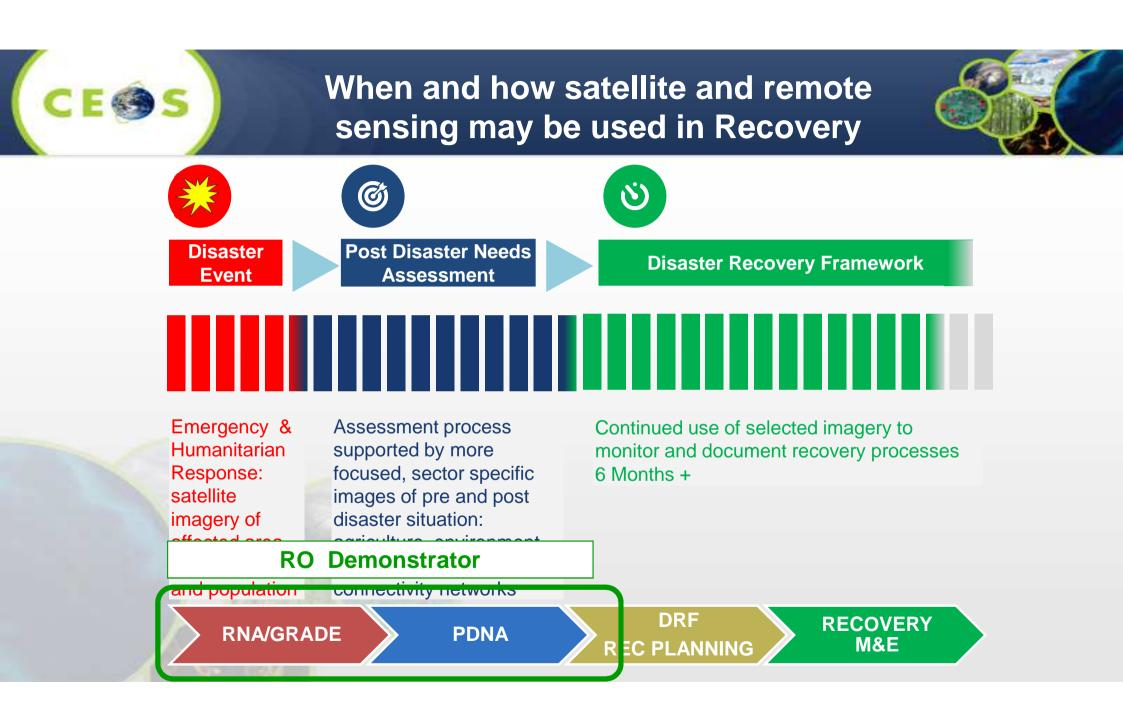
When and how satellite and remote sensing may be used in Recovery



Emergency &Assessment processHumanitariansupported by moreResponse:focused, sector specificsatelliteimages of pre and postimagery ofdisaster situation:affected area,agriculture, environment,infrastructureinfrastructure, housing,and populationconnectivity networks

Continued use of selected imagery to monitor and document recovery processes 6 Months +

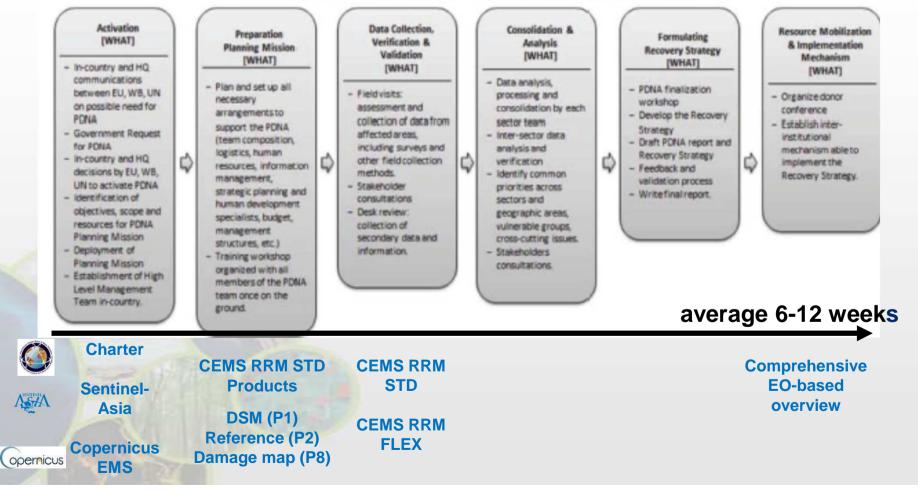


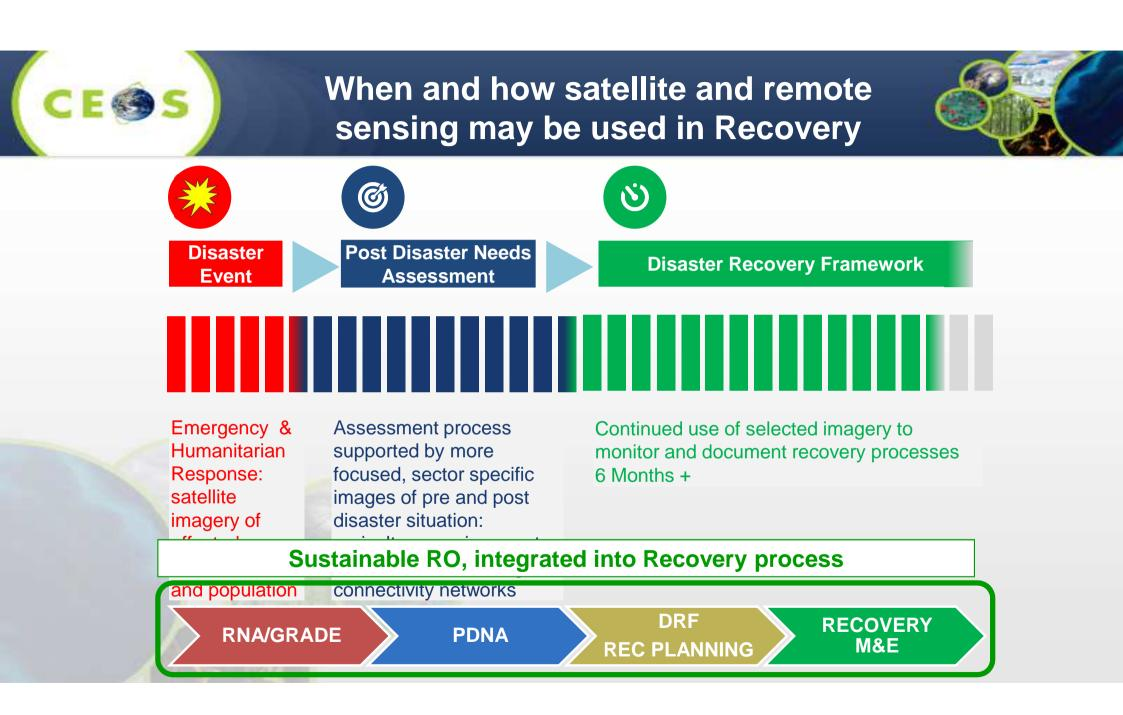


Baseline mapping		Monitoring
Buildings, shelters	Building footprint mapping Urban blocks with damage grading	Building removal and construction Change in urban land use, morphology, density
Camps/IDP	Location of spontaneous and organized gathering areas Location of temporary dwellings Possibility of camp placement	Camp removal and installation Tent removal and installation
Transport	Baseline transport network Accessibility analysis Proximity analysis	Rebuilt transport facilities New transport facilities Removal of transport facilities Accessibility analysis Proximity analysis
Infrastructure	Baselines	Infrastructure change
Environment	Landcover Baseline vegetation change (e.g. mangroves, forested areas, agriculture)	Change in landcover* Loss of vegetation* Vegetation re-growth*
Topography Land Use/Cover	DEMs, Land use/Land cover maps	Land use/Land cover change maps*

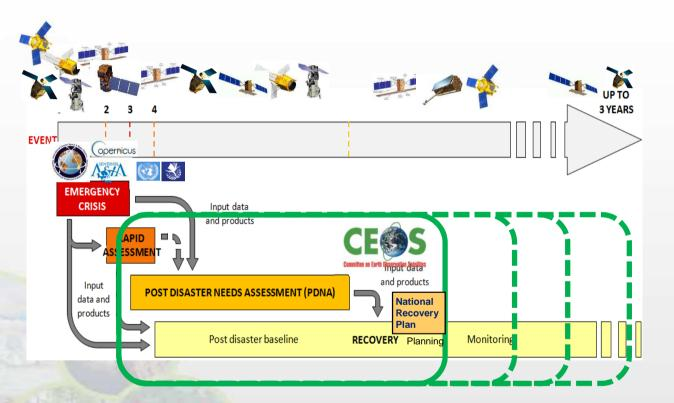
On the shelf EO products and services available for PDNA / Recovery

Post-Disaster Needs Assessment Process





Objective in medium term : RO integrated in Recovery process



"Recovery Observatory" : Process allowing operational use of EO for Rapid Assessments, PDNA, Recovery planning & Recovery M&E

RO Demonstrator Team Membership

- CEOS WGD RO Demo lead: Hélène de Boissezon (CNES), Andrew Eddy (RO Sec, Consultant to CNES)
- WB: Rashmin Gunasekera, Claudia Soto + ESA liaison (TBD)
- GFDRR: Mare Lo, Elad Shenfeld
- EU/EC: Claes Andersson, Dominique Blariaux, Thomas Hockley Attilio Gambardella, Peter Spruyt
- UNDP: Rita Missal
- UNOSAT: Samir Belabbes, Einar Bjorgo
- NASA: Jean-Paul Vernier
- ESA : Philippe Bally, Christoph Aubrecht
- CEOS WGD Leader: David Green / Dave Borges (NASA)
- CEOS WGD Data Coordination Team: Pierric Ferrier (CNES)
- GEO Sec: Steven Ramage (interim GEO Sec Disasters focal point)

CEOS RO Demonstrator – Workplan

- 3-year RO Demonstrator to validate technical model, focusing on early recovery step
- Ad hoc Demonstrator (no formal structure), based on best effort, between satellite EO community, DRM / Recovery international stakeholders.
- User-driven approach : activated by Tripartite Agreement partners (UNDP, GFDRR/WB, EU)
- RO demonstrator activations extend Charter / Copernicus observations to complete damage assessment and support Recovery planning (disasters, geography, assessment type)
- In-kind contributions from Recovery partners
- Contributions from CEOS partners (data and value-adding) : ASI, CNES, CSA, NASA, ...
- 1st RO Demonstrator test late 2020/early 2021; 3-5 RO Demonstrations over 2021-2023
- Standard duration of observatories to be three to six months with strong emphasis on early
 observations; possibility of extension with outside support for longer-term monitoring
- 2023: report to CEOS Plenary and partners : lessons learned, recommendations

RO Demonstrator seeks approval of Implementation Plan further to WGD #14 mtg and presentation by WG Chair to 2020 SIT.

RO Demonstrator & G-RO progress

- **RO Demonstrator** approved in principle at **CEOS SIT #35 April 2020** Implementation Plan presented today
- Case study of recent PDNAs / RPBAs / GRADEs and survey of past rapid assessment leaders : ongoing
- Meetings with :
 - EU contact person at FPI/PDNA-RPBA (Claes Andersson) and consultant team (Particip D Blariaux)
 - EC contact person at Copernicus EMS (Attilio Gambardella, replacing Francoise Villette) and team
 - RO Demonstrator group mtg #6 (replaces "Generic RO ad hoc group" : same membership)
 - RO Demonstrator group mtg #7 (June 17th)
 - World Bank D-RAS team and ESA representative at WB for EO4SD and EO Clinic
 - Liaison with UNDP and UNOSAT.
 - Consultations with space agencies on satellite contributions: ASI, CNES, DLR, ESA, NASA, and others (CONAE, CSA/CCMEO initiated but not completed)
- Demonstrator will be triggered by PDNA planning teams who will propose RO following Charter activation and PDNA or other assessment mission (cf Implementation Plan)
- Linkages with other programs and resources initiated (ESA/EO Clinic, ESA/GDA) and on going (letters sent to the international Charter, Copernicus EMS – to be completed with Sentinel Asia, UN SPIDER, Foundations, ¹⁰...)



RO Demonstrator Triggering and Set Up



- RO Demonstrators based on extension of Charter activations for major events retained by Recovery stakeholders and RO Demo team.
- **RO Demo leadership** will liaise with Tripartite Agreement partners (World Bank/GFDRR, UNDP, EU) and monitor possible activations.
- All activations are at request of a Tripartite partner.
- Request to activate an RO is made by the partner to CEOS through RO Demonstrator lead, who
 consults with CEOS RO Demo partners and confirms best effort contribution as planned in
 Implementation Plan. This takes place in the 2 to 3 weeks following the event. Only activations
 requested by Tripartite partners and deemed feasible by CEOS RO Demo partners will be approved.
- Activation Plan for each RO is drafted and submitted to RO Demonstrator Team, covering scope and length of activation, key milestones and reporting process on use of satellite data in RO.
- For each RO, a RO liaison is designated (volunteer agency) who works directly with PDNA (or other) user team to establish requirements, organise access to satellite-derived data products, coordinate with value-adding partners and report to RO Demonstrator Team. The RO liaison is designated from one of the RO Demonstrator partners. He/She will also update the Activation Plan if required during the 2 to 6 month activation period.



RO / Capacity Building issue

- Capacity Building is systematically part of international stakeholders activities in a country.
- Existing capacity would be an asset for triggering RO but variety of scenarios and ad hoc approach should be set up.
- Linkages with WG CapD capacities : to be analysed
- Proposed strategy: identify local node of expertise; evaluate capacity; make linkages to existing data streams and value-adding sources; develop ad hoc CB plan; hand-off.
- Capacity Building is critical but requires **long-term commitment**. RO activity can initialize CB plan and set wheels in motion.
- Capacity Building should focus on Recovery monitoring rather than Early Recovery, so is mostly outside scope of RO Demonstrator : WG CapD scope?



RO Demo Implementation Plan – Partner Contributions (1/2)

CEOS Agencies

<u>ASI:</u> contribution of Cosmo-SKYMED imagery during the RO activations. Possibility of value-added contributions in support of one activation on a best effort basis through ASI partner eGEOS (to be explored Q3 2020)

<u>CNES</u>: contribution of Pleiades and SPOT imagery. Contribution of value-added products through CNES contract to supporting partner in support of one activation on a best effort basis.

DLR: TerraSAR-X data in extension of Charter activation for 3 to 5 ROs over three years. Possibility of value-added contributions for one activation on a best effort basis through DLR-ZKI (to be explored Q3 2020).

ESA: access to ESA EO Clinic at request of World Bank or UNDP – three months support to provide value-adding in conjunction with one or two activations of the RO – approximate cost of each activation provided 45k.

European Union and **EC/Copernicus**: Support through CEMS Risk and Recovery STD service at request of EU Delegation in affected country or other Copernicus Authorised User, to generate standard recovery products. Membership in RO Demonstrator Team. Possible role as RO liaison through Particip, for selected activations on a best effort basis, especially if EU is lead for PDNA/RPBA process for selected activation.

NASA: Membership in the RO Demonstrator Team – possible support through NASA centres on a best effort basis based on selected activations, as well as possible commercial data contributions or liaison with providers (Planet, Maxar, etc).

Still to be discussed: CONAE, CSA/CCMEO, others... consultations continuing through the fall.



RO Demo Implementation Plan – Partner Contributions (2/2)

Non-CEOS agencies and organizations

World Bank / GFDRR: activation of ESA's EO Clinic (approx. 45k for value added support). Possible liaison support especially during assessments conducted by World Bank or GFDRR.

<u>UNDP</u>: support for the publication of the final report of the RO Demonstrator. Small dedicated budget of 10k to be used for selected value-adding activity on a best effort basis. Possible use of Standard Operating Procedures established with UNOSAT to organise UNOSAT support to RO. Possible activation of ESA's EO Clinic to be explored.

<u>UNOSAT</u>: possible use of Standard Operating Procedures to provide value-adding information products to RO.





Thanks for your attention!