

# Data Coordination Team (DCT) Report


Laura Frulla CONAE

WG Disasters 18 (presential & virtual) 4 – 6 October 2022





## Reports Status Received During 2022(1/2)



#### Approved by ASI, CNES and DLR (quota renewed):

- ✓ Icelandic volcanoes
- ✓ Southern Andes volcanoes
- √ Kamchatka-Kuriles Supersite
- ✓ Marmara Region Supersite
- ✓ Virunga Volcanoes Geohazard Supersite




# Reports Status Received During 2022(2/2)



- Under agencies evaluation (ASI, CNES and DLR):
  - ✓ Etna Supersite
  - ✓ Campi Flegrei-Vesuvius Supersites
- Expected late 2023:
  - √ Volcano Demonstrator
- Presented during 2022 (free and open data):
  - ✓ Flood Pilot with GEO-LEO-SAR for areas of intensive flood risk



# **Expected Reports**



#### ∜ <u>late 2022</u> :

- √ Hawai, late 2022
- ✓ China Eathquakes

- ✓ Landslide Demonstrator
- ✓ Seismic Hazards Demonstrator

### 

- √ Volcano Demonstrator
- ✓ Taupo Volcano
- ✓ Ecuador Volcanoes
- ✓ San Andreas Fault NL

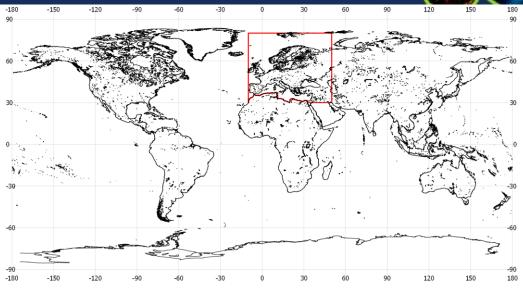
- ✓ Nicaragua supersite
- ✓ Wild Fire Pilot



#### **SAOCOM Data Access**



- ♦ From ASI-CONAE cooperation:
  - ➤ Inside ASI exclusivity area: 30°-80°N latitude 10°W-50°E longitude
  - ➤ Outside ASI exclusivity area, u\_inter@conae.gov.ar



SAOCOM Catalogue can be navigated freely to identify already existing data. Upon registration, quicklooks can be seen: <a href="https://catalogos.conae.gov.ar/catalogo/catalogoSat.html">https://catalogos.conae.gov.ar/catalogo/catalogoSat.html</a>



#### Steps to Request SAOCOM



- Send letter to: <u>u\_inter@conae.gov.ar</u>
- ➤ Direct the letter to CONAE's CEOS Principal (Eng. Raul Kulichevsky) describing the overall project, its objectives, duration, participants, the area of interest (including, if possible, files in KML or Shapefile formats).
- ➤ Sign the License of Use by the project participants who will work with the images.
- > Require the images to <u>u\_inter@conae.gov.ar</u> (archived/ new).

Data will be transferred through FTP





## Thank you